

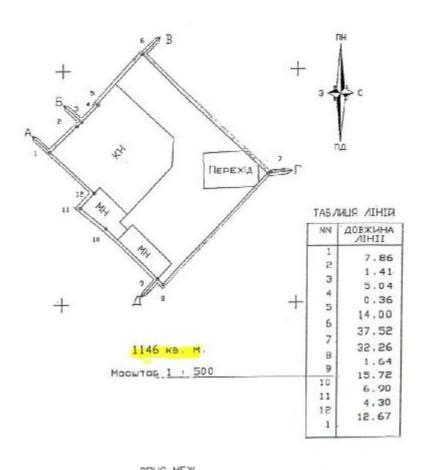


Complex area	6893 m <sup>2</sup>
Projected number of flours	7
Land Zoning	The land for commercial and other use
Land's Status	0,1146 ha are leased for 25 years form 27.11.2003
Parking	Projected underground parking for 32 vehicles

- This Land is located in the center of Podil district, which is one of the historical places in Kiev, in 30 m from the subway station "Kontractova Ploschad"
- The Design Project of the office and trading complex construction is developed and approved
- An active construction of commercial buildings is being held in the district

# Construction Project of the office and trading complex on Konstantinovskaya str. 17, Podil district Master Plan of the project with the location of the site



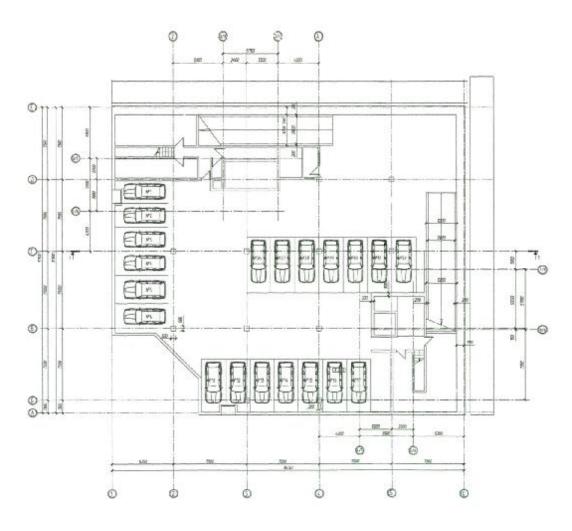


ВдАдоБ	Товориство з оживженое выповідельніств "ДАБЛ ю ДЖЕЯ ОКРЕЯН. ЛТД"
Вд В до В	Коминальне підприсиство по этримськю житлового господорство Подільського р-ны
Ba B ao I'	Землі зогольного користавання (взл.Костянтинаська)
ВДГДОД	Эсилі эогольного комиставання (вып.Нихия Вол)
Ba A ac A	Комынальне гадприемотво по этримонне хитирового господорство Подиновкого р-мы ГУЗР - КМДА - НІЗВ
	MEPTOBUR THAN MICTA
	2 n -n=- 2004
	PARK TERCHIPET IN THERETOR

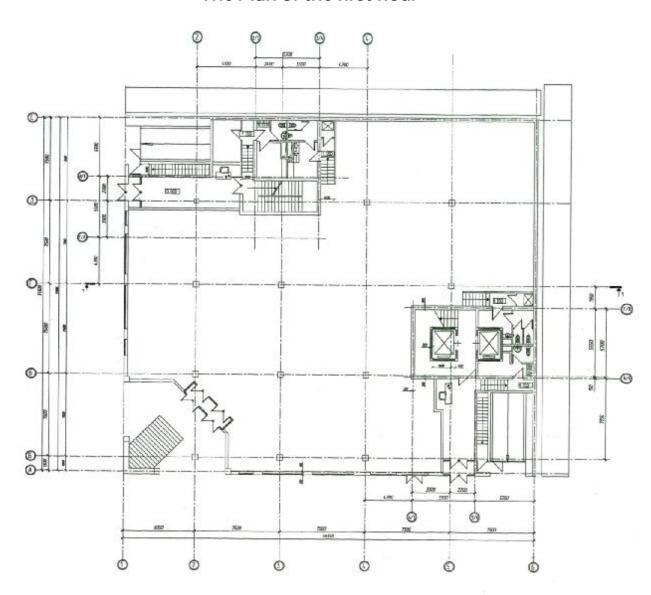
4-101541



Floor plan of the underground parking



The Plan of the first flour







Фоторозгортка проектна кварталу по вул. Костянтинівській.